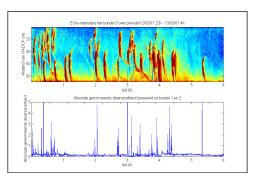
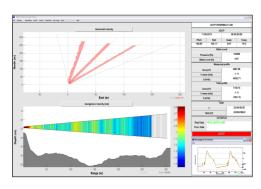
# ViSea-H DAS

With ViSea-H DAS you can configure, acquire, playback and reprocess data from a Teledyne RDI Horizontal ADCP.

FEATURES

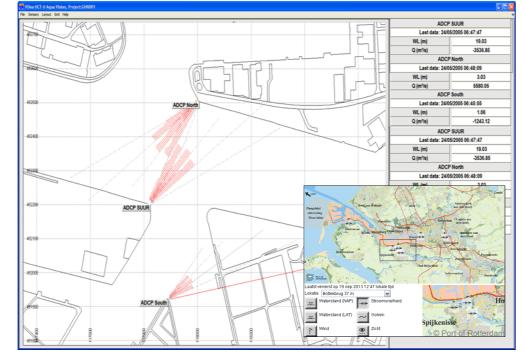
- Calculate discharge
- Multi-sensor acquisition, e.g. water level sensor, CTD
- User defined ASCII output
- Post-acquisition corrections
- Multilingual capability
- Derive water velocity homogeneity using Cauchy-Schwarz theorum
- Multi-thread technology
- Automatic ADCP tests
- Unique configuration file per measurement
- Send hard-, software and no -interrupt break
- Batch data (re)processing
- Bin mapping current axes

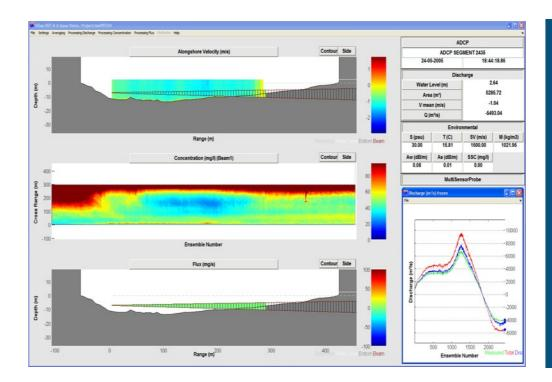




# Welcome to ViSea-H DAS

Introducing the leading software suite for all your horizontal ADCP applications. With ViSea-H DAS you can acquire real-time data from horizontal ADCPs with your choice of external sensors. Expand your capabilities with two powerful toolboxes: the Harbour Control Toolbox (HCT) to manage multiple horizontal ADCPs and the Plume Detection Toolbox (PDT-H) to monitor suspended sediment fluxes.





# HARBOUR CONTROL TOOLBOX

Manage real-time data from multiple horizontal ADCPs and external sensors to enhance harbour efficiency and vessel safety.

- **FEATURES**
- Manage multiple stationary **ADCPs**
- Multiple external sensor input
- Use with ViSea-H and ViSea DAS

- Supports instrument configuration and data handling
- Watchdog function for continuous operation
- Enables combined profiling
- Plot velocity data in chart overview
- Import .dwg or .dxf mapfile of port or harbour

# COMPATIBILITY

- Teledyne RD Instruments Workhorse H-ADCP
- Windows 2000, XP, Vista, 7,8

# COMMUNICATION


- Real-time and on-line
- Serial, ModBus, LAN, GPRS, radio modem, TBox
- TMX communication protocol
- User defined ASCII out

# **HYDRODYNAMIC** MODEL

Calculate discharge based on a 2D model. Extensive calibration measurements are no longer necessary.

Model Inputs

- Current velocity
- Water level
- Air pressure
- Bottom geometry
- Bottom roughness



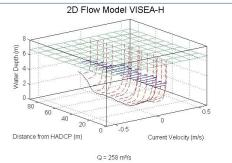


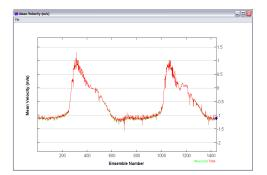
# PLUME DETECTION TOOLBOX

Monitor suspended sediment concentrations/fluxes in real-time using horizontal ADCP data.

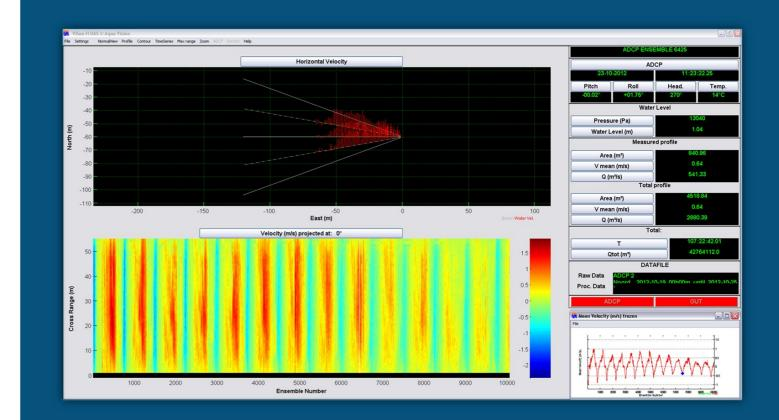
## FEATURES

- Derivation based on vertical profile method
- Optimize calculated values by scaling using additional field measurements
- Cross channel integration of sediment flux values
- Iterative calculation of sediment attenuation
- Capable of (post)processing self-contained horizontal ADCP data
- Post-processing optimization - e.g. calibration coefficients, & grain size distributions
- Derive multi-parameter correlations (ADCP/OBS, ADCP/water sample, OBS/ water sample)
- Date and time stamping











# ViSea-H DAS SOFTWARE SOLUTIONS FOR HORIZONTAL ADCPs

**AQUA VISION** HYDRO- & OCEANOGRAPHIC CONSULTANCY

Servaasbolwerk 11 3512 NK Utrecht The Netherlands T. +31 30 245 98 72 F. +31 30 245 94 99 info@aquavision.nl www.aquavision.nl





